Bognor Town Trail: Maps

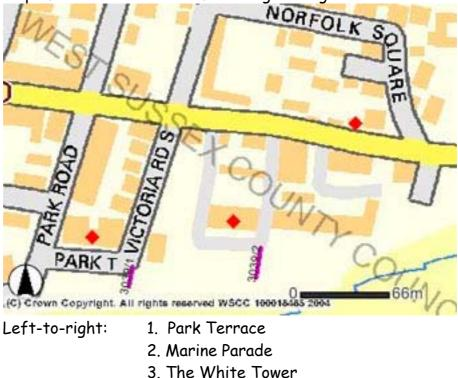
Source 13a. Map of the Bognor Regis Town Trail



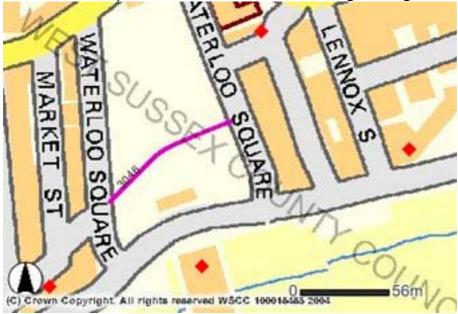
Note: These maps are extracts from the West Sussex County Council Interactive Map (iMap) and are copyright of the Ordnance Survey. They may be used in the classroom but must not be reproduced for any other purpose.

See Teachers' Notes for further details on how to access the iMap.

Source 13b. Map of the western area of the Bognor Regis Town Trail



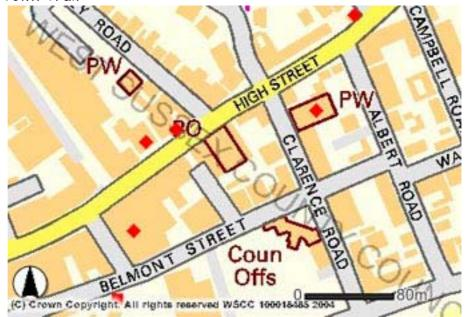
Source 13c. Map of the central area of the Bognor Regis Town Trail



Left-to-right: 4.

- 4. The Royal Hotel
- 5. The Pier
- 7. The Unicorn Hotel
- 6. The Carlton Hotel

Source 13d. Map of the eastern area of the Bognor Regis Town Trail



Left-to-right:

[Bognor Regis Tourist Information Centre]

- 8. The Arcade
- 9. The William Hardwicke public house
- 10. The Lock Centre
- 11. The Roman Catholic Church
- 12. Den Lodge